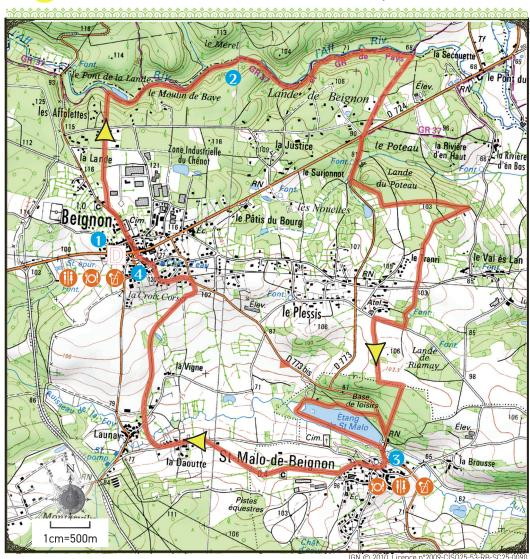


HIKE & RIDES



The Aff Valley Loop

Destination Brocéliande - Communauté de communes du Pays de Guer





🧥 Chapel

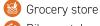
Picnic area



Toilets

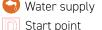


Shops.



Bike rental





START POINT: BEIGNON VILLAGE CENTER

(GPS coordinates: 02° 10' 18.192" 0 / 48° 01' 18.286" N)



DISTANCE: 14 km

This route is closed during the hunting season (1/10 to 31/03)

NOTEWORTHY SITES

- 1 Beignon: lovely architecture using local schist. The church has beautiful listed stained-glass windows from the sixteenth century and sculpted wall plates on the timber work.
- The Aff Valley: the mysterious valley where Queen Guinevere is said to have confessed her love to Lancelot of the Lake. Enjoy a few slides down the huge Rocher Glissant [rock slide] and admire the wild beauty of the rocky Casse-Cou formations.
- Saint-Malo de Beignon: take a circuit of the lake towards the miniature port, linger in the beautiful Bishops' Garden and admire the church doorway and tombstones of the Bishops of Aleth.
- The house of Father Gabriel Deshayes: renovated and open to the public. Renowned locally, Father Gabriel Deshayes founded the Order of the Sisters of Saint Gildas and co-founded the Brotherhood of Lamenais de Ploërmel.

PROTECT THE ENVIRONMENT

- Stay on the trails to avoid trampling plants and to minimise erosion,
- · Close all gates behind you
- Take your rubbish with you until you find a bin,
- Respect the fauna and flora; learn about the importance of conservation
- Ask the local authorities about the hunting season. Some routes may be dangerous during this period

SUIVEZ LE BALISAGE



Correct route





Turn left



CONTACT

Tourist office of l'Oust à Brocéliande Communauté

- La Gacilly | 02 99 08 21 75
- · Malestroit | 02 97 75 45 35
- Guer | 02 97 22 04 78

tourisme@oust-broceliande.bzh

Check out other hikes and rides on the Destination Brocéliande website www.broceliande-vacances.com



